#### PRELIMINARY PLAN



Nigel Valley Neighbourhood Plan

# **NIGEL SQUARE**



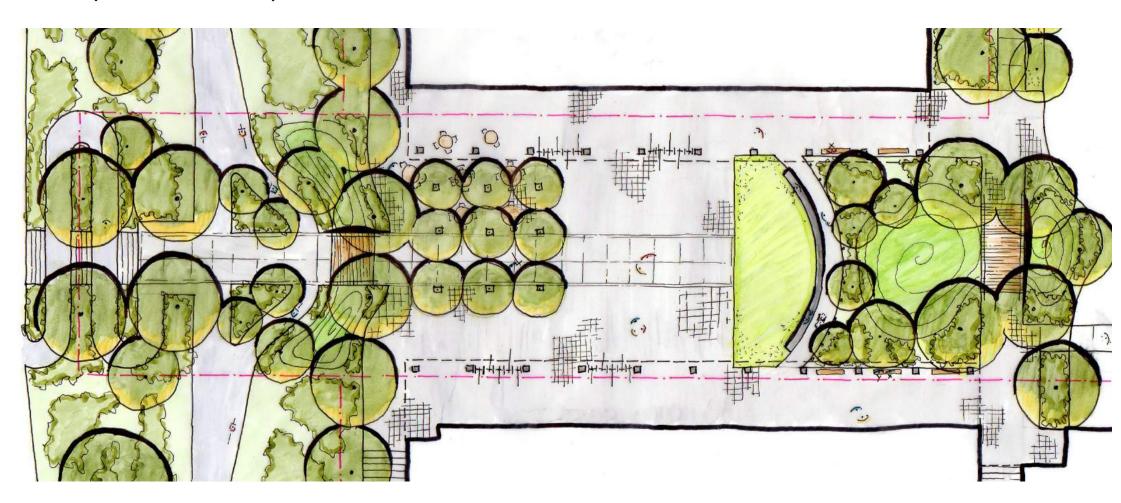






Nigel Valley Neighbourhood Plan


#### Concept Sketch of Square





### NEIGHBOURHOOD PARK



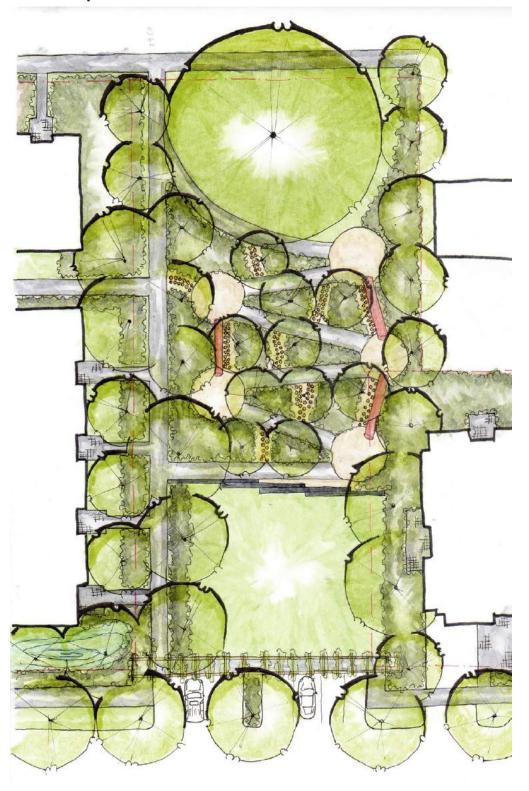








Concept Sketch



Nigel Valley Neighbourhood Plan

### **NIGEL AVENUE • Street Sections**



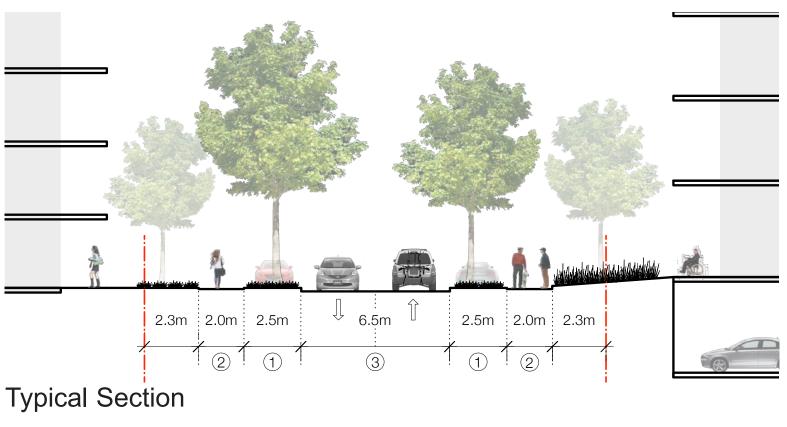








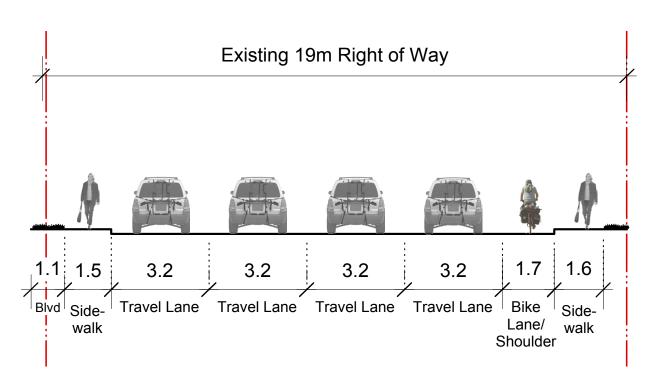
Nigel Valley Neighbourhood Plan





Section at Park

# **VERNON AVENUE • Existing Streetscape**



1.2%
29.7%
VERNON AVE
36.0%
26.9%
MALL ACCESS
6.3%

**Typical Existing Section** 

Lane Usage

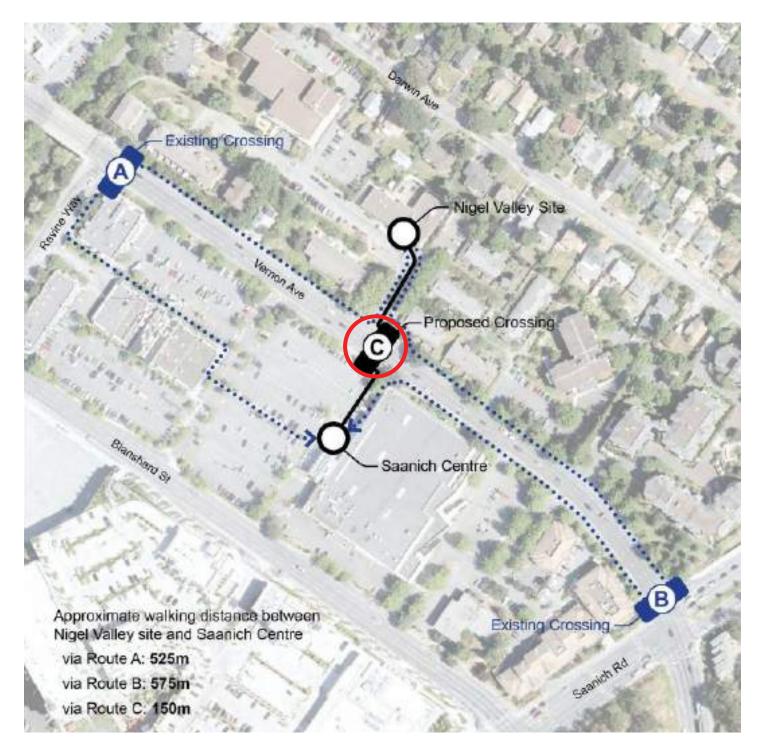




Vernon Avenue Existing Conditions

Nigel Valley Neighbourhood Plan

# VERNON AVENUE • Proposed Midblock Crosswalk

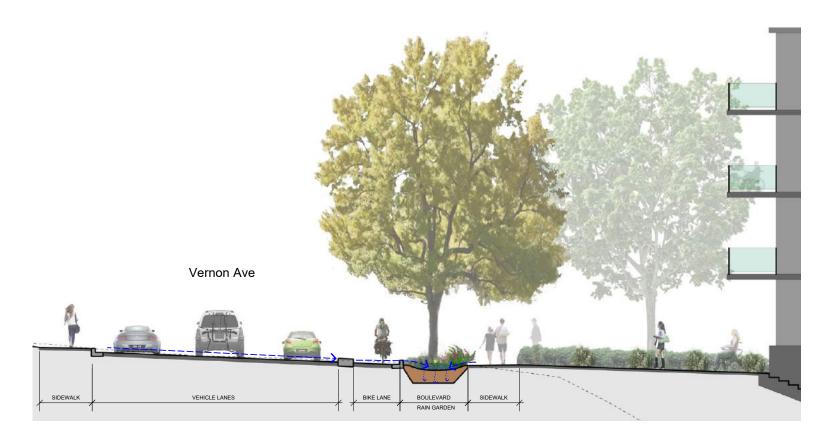


Proposed mid-block crosswalk on Vernon Avenue connecting Nigel Valley site to Saanich Centre




**Example Crosswalk** 

# **VERNON AVENUE • Proposed Streetscape**







Typical Section: Reduce to 3 Travel Lanes

# Proposed Vehicular Access Locations

